Memoirs of the Museum of Victoria 56(2):671-675 (1997) https://doi.org/10.24199/j.mmv.1997.56.69

ANT COMMUNITIES AS BIO-INDICATORS IN RELATION TO FIRE MANAGEMENT OF SPOTTED GUM (EUCALYPTUS MACULATA HOOK.) FORESTS IN SOUTH-EAST **OUEENSLAND**

CAS VANDERWOUDE,¹ ALAN N. ANDERSEN² AND ALAN P. N. HOUSE¹

¹Queensland Forestry Research Institute, Queensland Department of Primary Industries, MS 483, Fraser Road, Gympie, Qld 4570, Australia ²Tropical Ecosystems Research Centre, CSIRO, PMB 44 Winnellie, NT 0821, Australia

Abstract

Vanderwoude, C, Andersen, A.N. and House, A.P.N., 1997. Ant communities as bio-indicators in relation to fire management of spotted gum (Eucalyptus maculata Hook.) forests in south-east Queensland. Memoirs of the Museum of Victoria 56(2): 671-675.

As a pilot test of the potential for using ant communities as bio-indicators in forest monitoring programs, the effects of different fire regimes on ant community structure were studied at Bauple State Forest in 1994 and 1995. Three sites had been subjected to long-term burning regimes of: annual burning; periodic burning (2-3 years); and no burning. Two grids of pitfall traps were established in each compartment, and ants were sampled monthly between May 1994 and April 1995. A total of 88 species from 42 genera were recorded, with 74 species found from the annually burned site, 63 from the periodically burned site, and 43 from the unburned site. The relative abundance of Eyrean (arid) taxa was particularly high (36%), and that of Bassian (cool temperate) taxa low (8%) at the annually burned site, with the reverse true for the unburned site (14% and 20% respectively). Burning frequency also affected the dominance of functional groups. The relative abundance of Dominant Dolichoderinae (species of *Iridomyrmex*) was positively related to fire frequency, while Opportunists (mostly species of Rhytidoponera) comprised 65% of all ants at the unburned site, but only 16% at the annually burned site. These site differences conform to known ant-firehabitat relationships elsewhere in Australia. We have not only shown that ant communities are sensitive to fire management practices in Bauple State Forest, but have demonstrated that an effective ant sampling program is a practicable option.

Introduction

There is increasing interest in the use of 'indicator' groups of invertebrates for assessing and monitoring ecological change associated with land management practices (Rosenberg et al., 1986; Noss, 1990; Spellerberg, 1993; Williams, 1993). In the context of forest management, a variety of major disturbances (including timber harvesting, fire and grazing) have the potential to be monitored using indicator groups. Such monitoring has traditionally focused on vascular plants and vertebrates, but there is growing acknowledgement that these taxa provide a limited view of the state of an ecosystem after disturbance. A more reliable indication of ecosystem health is likely to be provided by invertebrates (Rosenberg et al., 1986; Spellerberg, 1993; Williams, 1993), and the recent development of rapid biodiversity assessment tcchniques (Oliver and Beattie, 1993, 1996) makes invertebrates a realistic monitoring option.

Ants are ideal candidates for use as bio-

indicators in the Australian environment because:

- 1. they are highly abundant and diverse in most habitats;
- 2. they are functionally important at all trophic levels:
- 3. they can be sampled and sorted with relative ease;
- 4. species composition is highly sensitive to ecological change; and
- 5. species can be classified into functional groups which vary predictably in relation to environmental stress and disturbance (Majer, 1983; Greenslade and Greenslade, 1984; Andersen, 1990, 1995).

Ants have a long history of use as bio-indicators of restoration success following mining (Majer, 1983, 1984, 1985; Andersen 1993a), and more recently have been incorporated into forestry monitoring programs, especially in relation to fire (Neumann, 1992; York, 1994).

The Queensland Forcstry Research Institute has recently established a pilot ant survey program as a basis for their potential use as indicators of the ecological effects of forest management practices (Vanderwoude et al., submitted). Ants have been surveyed at sites subject to different burning regimes, and the differences in ant communities at these sites are reported here.

Methods

Study site

Our study was conducted in Bauple State Forest (25° 55'S, 152° 40'E), approximately 225 km N of Brisbane in south-east Queensland. The arca is part of the humid subtropics (Brown and Turnbull, 1986). Mean annual rainfall is 1100 mm, with over 50% falling in the summer months between December and March.

Bauple State Forest consists mainly of open eucalypt forest with an understorey of Acacia species. Dominant canopy trees are Eucalyptus maculata Hook. and Eucalyptus drepanophylla F. Muell. ex Benth., while the main understorey trees are Acacia aulacocarpa Cunn. ex Benth. and Acacia leiocalyx (Domin) Pedley. Alphitonia excelsa (Cunn. ex Fenzl) Reissack ex Benth. and the introduced weed Lantana camara L. are also common in the understorey where the soils are deeper and more fertilc.

Three sites within the forest had been subjected to experimental burning regimes as follows:

- annually burned (314 ha) by spring fires since 1952;
- 2. periodically burned (423 ha) by spring fires every 2-3 years since 1973; and
- 3. unburned (296 ha) since at least 1946.

Annual and periodic burning have resulted in the development of a grassy ground layer and a reduction of woody understorey plants, while the absence of fire at the unburned site has resulted in a heavy litter layer and the establishment of a greater proportion of fire-sensitive understorey plants in favour of grasses (Henry, 1961; Henry and Florence, 1966; House, 1995).

Sampling

Ants were sampled by pitfall traps within two plots at each site. These were selected to capture within-site variation, and do not represent treatment replicates. Nine pitfall traps (18 mm o.d. test tubes inserted in permanent sleeves, following Majer, 1978) were established in each plot, as a 3 x 3 array with 5-m spacing. Preservative was 70% ethanol to which a small quantity of glycerol had been added. Digging-in effects (Greenslade, 1973) were minimised by establishing plots several weeks prior to opening the trapps. Pitfalls were opened for seven days each month from May 1994 to April 1995.

Analysis

Ants were sorted to species, and species abundances in each trap were square-root transformed to avoid distortions caused by large numbers of individuals falling into a few traps (Southwood, 1978; Andersen, 1983, 1991). A species' total abundance was defined as the sum of transformed abundances from individual traps. Data from the two plots within a site were pooled for all analyses. Details of ant species composition are given elsewhere (Vanderwoude et al., submitted), and the analyses presented here are restricted to site comparisons of species richness, biogcographic profiles, and functional group composition.


Each species was described as having Eyrean (arid), Bassian (cool-temperate) or Torresian (tropical) affinities, or as being Widespread, according to the distribution of the speciesgroup to which it belongs. Such designations were based on the second author's understanding of the biogeography of the Australian ant fauna, following and extending those published elsewhere (e.g. Andersen. 1993a; 1993b). Species were classified into functional groups according to their habitat requirements and competitive interactions. following Greenslade (1978) and Andersen (1990, 1995). These groups arc: Dominant Dolichoderinae; Subordinate Camponotini; Hot, Cold. and Tropical climate specialists: Cryptic species; Opportunists; Generalised Myrmicinae; and Specialist Predators. Ant species richness and composition were compared across sites. The relative abundances of Dominant Dolichoderinae, Generalised Myrmicinae, and Opportunists were used to classify the ant communities of each plot following Andersen (1995) as a tool for exploring the possible impact of disturbance (fire) on community structure.


Results

A total of 88 species from 42 genera were recorded, with species richness being greatest at the annually burned site (74 species), least at the unburned site (43 species) and intermediate at the periodically burned site (63 species). These site differences were not simply artefacts of increased 'trappability' at burned sites following fire-induced habitat modification (Vanderwoude et al., submitted).

Most of the 88 species recorded represented either Widespread (40%) or Bassian (29%) taxa, with 20% and 11% having Torresian and Eyrean affinities respectively. The relative abundance of Eyrean taxa was particularly high (36%), and that of Bassian taxa low (8%) at the annually burned site, with the reverse true for the unburned site (14% and 20% respectively; Fig. 1). Ants from Widespread species-groups dominated each site, with the relative abundance of this group inversely related to frequency of burning.

The most abundant functional groups were Generalised Myrmicinae (particularly species of Pheidole - 31% of total ants), Opportunists (particularly species of *Rhytidoponera* — 28%) and Dominant Dolichoderinae (species of Iridomyrmex - 27%). Together, these three groups accounted for 86% of total abundance and 41% of species richness. The relative abundances of functional groups varied markedly across sites (Fig. 2). The relative abundance of Dominant Dolichoderinae was positively related to fire frequency. Conversely, Opportunists comprised 65% of all ants at the unburned site, but only 16% at the annually burned site. Following Andersen (1995), ant community classifications at the annually burned, periodically burned, and unburned sites are DD3GM, DD2GM and **DD10PP** respectively.








Figure 2 Relative abundance of the three major functional groups at each site.

Discussion

Ant community response to fire

Site species richness, biogeographical profiles, and functional group composition all varied systematically with fire frequency. With increasing fire frequency, species richness increased, the relative abundances of Eyrean taxa and Dominant Dolichoderinae increased, and the relative abundances of Bassian taxa and Opportunists decreased. Although the lack of treatment replication places constraints on the validity of attributing these site differences to the effects of fire, the differences in vegetation structure are known to be due to fire (Henry, 1961; Henry and Florence, 1966; House, 1995), and the above variation in ant community structure is consistent with these differences. In northern Australia, greatest ant diversity occurs in open (savanna) habitats, and the rainforest fauna is relatively depauperate (Taylor, 1972; Andersen and Majer, 1991; Andersen, 1992). Open habitats are dominated by species of *Iridomyrmex* (Dominant Doliehoderinae), many of which have Eyrean alfinities (Andersen 1993b). Species of Iridomyrmex are commonly absent from heavily shaded habitats, where Opportunists are often the most abundant ants (Andersen and Majer, 1991; Andersen and Reichel, 1994; Reichel and Andersen, 1996), reflecting a lack of competition from behaviourally dominant ants.

These fire-habitat-ant relationships are reflected in the ant community classifications of each site. In a national context, DD2GM (periodically burned) and DD3GM (annually burned) communities are characteristic of open sites experiencing warm climates, whereas DD10PP (unburnt) communities are characteristic of shady environments (Andersen, 1995).

The responses of ant communities to fire reported here parallel those recorded from savanna forests of monsoonal Australia (Andersen, 1991). Compared with unburned savanna, annually burned sites have higher species richness and a far greater abundance of Iridomyrmex, with sites burned every 2 years supporting intermediate communities. Annually burned savanna supported DD3GM communities (Andersen, 1995), as did the annually burned site in the present study. Unburned savanna supported DD1GM communities (Andersen, 1995), with Generalised Myrmicinae being the most abundant ants, rather than Opportunists as was the case in our unburnt site. We attribute this difference to the warmer elimate, and generally higher abundance of Generalised Myrmicines, of the monsoonal region.

Ants as bio-indicators in forestry management

Our study has shown that ant communities are sensitive to fire management practices in Bauple State Forest, thus satisfying one of the major criteria for selection of suitable indicator taxa. Importantly, we have also demonstrated that an effective ant-sampling program is a practicable option. Without any experience in invertebrate survey and systematics, one of us (the senior author) was able to run the sampling program and effectively sort specimens to species, after some initial training and further consultation with a specialist (the second author). Moreover, the use of functional groups within a general framework of community classification in relation to environmental stress and disturbance (Andersen, 1995), means that patterns of community composition could be interpreted without detailed knowledge of the biology of individual species.

In the future, we intend to test the suitability of using ant community responses to detect the more subtle impacts of forestry management practices. Using the results of the present study as baseline data, we have commenced an ant sampling program to monitor a replicated experiment involving the manipulation of fire and cattle grazing.

Acknowledgements

This work was funded by the Queensland Department of Primary Industrics Resource Management group and conducted by the Queensland Forestry Research Institute.

References

- Andersen, A.N., 1983. Species diversity and temporal distribution of ants in the semi-arid mallee region of northwestern Victoria. *Australian Journal of Ecology* 8: 127–137.
- Andersen, A.N., 1990. The use of ant communities to evaluate change in Australian terrestrial ecosystems: a review and a recipe. *Proceedings of the Ecological Society of Anstralia* 16: 347–357.
- Andersen, A.N., 1991. Responses of ground-foraging ant communities to three experimental fire regimes in a savanna forest of tropical Australia. *Biotropica* 23: 575–585.
- Andersen, A.N., 1992. Regulation of 'momentary' diversity by dominant species in exceptionally rich ant communities of the Australian seasonal tropics. *American Naturalist* 140: 401–420.

Andersen, A.N., 1993a. Ants as indicators of

restoration success at a uranium mine in tropical Australia. *Restoration Ecology* 1: 156–167.

- Andersen, A.N., 1993b. Ant communities of the Gulf region of Australia's semi-arid tropics: species composition, patterns of organization, and biogeography. *Australian Journal of Zoology* 41: 399-414.
- Andersen A.N., 1995. A classification of Australian ant communities, based on functional groups which parallel plant life-forms in relation to stress and disturbance. *Journal of Biogeography* 22: 15– 29.
- Andersen, A.N. and Majer, J.D., 1991. The structure and biogeography of rainforest ant communities in the Kimberley region of northwestern Australia. Pp 333-346 in: McKenzie, N.L., Johnston, R.B. and Kendrick, P.J. (eds), *Rainforests of Australia*. Surrey Beatty and Sons: Chipping Norton.
- Andersen, A.N. and Reichel, H., 1994. The ant (Hymenoptera: Formicidae) fauna of Holmes Jungle, a rainforest patch in the seasonal tropics of Australia's Northern Territory. *Journal of the Australian Entomological Society* 33: 153–158.
- Brown, A.G. and Turnbull, J.W., 1986. The Australian environment. Pp 11–27 in: Turnbull J.W. (ed.), *Multipurpose Australian Trees and Shrubs*. Australian Centre for International Agricultural Research: Canberra.
- Greenslade, P.J.M., 1973. Sampling ants with pitfall traps: digging-in effects. *Insectes Sociaux* 20: 343– 353.
- Greenslade, P.J.M., 1978. Ants. Pp 109–113 in: Low, W.A. (ed.) The physical and biological features of Kunoth Paddock in central Australia. CSIRO Division of Land Resources Technical Paper No. 4, Canberra.
- Greenslade, J. and Greenslade, P., 1984. Invertebrates and environmental assessment. *Environmental Planning* 3: 13–15.
- Henry, N.B., 1961. Complete protection versus prescribed burning in the Maryborough hardwoods. *Queensland Forest Service Research Notes No.* 13: 1–13.
- Henry, N.B. and Florence, R.G., 1966. Establishment and development of regeneration in spotted gumironbark forests. *Australian Forestry* 30: 304– 316.
- House, A.P.N., 1995. Fire ecology research in Queensland native forest — current status and new directions. Pp 86-97 in: Roberts, B.R. (ed.), 6th Queensland Fire Research Workshop. Land Use Study Centre, University of Southern Queensland, Toowoomba.
- Majer, J.D., 1978. An improved pitfall trap for sampling ants and other epigaeic invertebrates. *Journal of the Australian Entomological Society* 17: 261–262.
- Majer, J.D., 1983. Ants: bio-indicators of minesite rehabilitation, land-use and land conservation. *Environmental Management* 7: 375–383.
- Majer, J.D., 1984. Recolonisation by ants in rehabili-

tated open-cut mines in nortrhern Australia. *Reclamation and Revegetation Research* 2: 279–298.

- Majer, J.D., 1985. Recolonization by ants of rehabilitated mineral sand mines on North Stradbroke Island, Queensland, with particular reference to seed removal. *Australian Journal of Ecology* 10: 31–48.
- Neumann, F.G., 1992. Responses of foraging ant populations to high-intensity wildfire, salvage logging and natural regeneration processes in *Eucalyptus regnans* regrowth forest of the Victorian Central Highlands. *Australian Forestry* 55: 29– 38.
- Noss, R.N., 1990. Indicators for monitoring biodiversity: a hierarchical approach. *Conservation Biology* 4: 355–364.
- Oliver, I. and Beattie A.J., 1993. A possible method for the rapid assessment of biodiversity. *Conservation Biology* 7: 562–568.
- Oliver, I. and Beattie A.J., 1996. Designing a costeffective invertebrate survey: a test of some methods for the rapid assessment of invertebrate biodiversity. *Biological Applications* 6: 594–607.
- Reichel, H. and Andersen, A.N., in press 1996. The rainforest ant fauna of Australia's Northern Territory. *Australian Journal of Zoology* 44.

- Rosenberg, D.M., Danks, H.V. and Lehmkuhl, D.M., 1986. Importance of insects in environmental impact assessment. *Environmental Management* 10: 773–783.
- Southwood, T.R.E., 1978. *Ecological methods with particular reference to insect populations*. Chapman and Hall: London.
- Spellerberg, I.F., 1993. *Monitoring ecological change*. Cambridge University Press: Cambridge.
- Taylor, R.W., 1972. Biogeography of insects of New Guinea and Cape York Peninsula. Pp 213–230 in: Walker, D. (ed.), Bridge and barrier: the natural and cultural history of Torres Strait. Australian National University Press: Canberra.
- Vanderwoude, C., Andersen, A.N. and House, A.P.N., submitted. Community organization, biogeography and seasonality of ants in an open forest of south-eastern Queensland. *Australian Journal of Zoology*.
- Williams, K.S., 1993. Use of terrestrial arthropods to evaluate restored riparian woodlands. *Restoration Ecology* 1: 107–116.
- York, A., 1994. The long-term effects of fire on forest ant communities: management implications for the conservation of biodiversity. *Memoirs of the Queensland Museum* 36: 231–239.